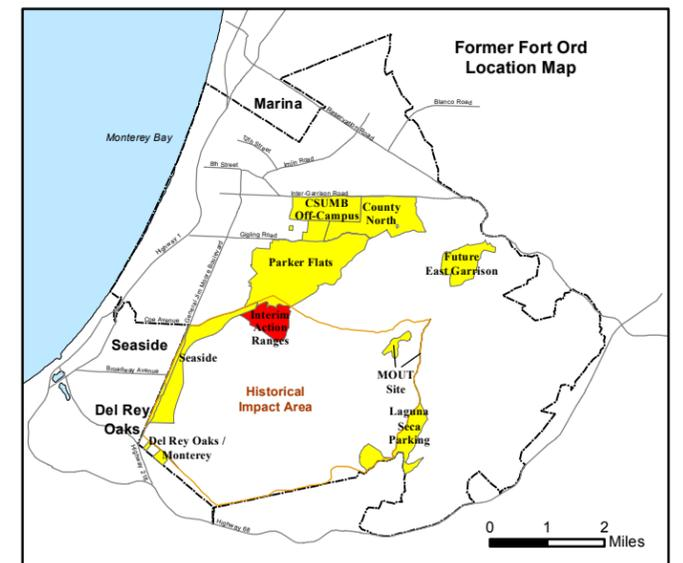
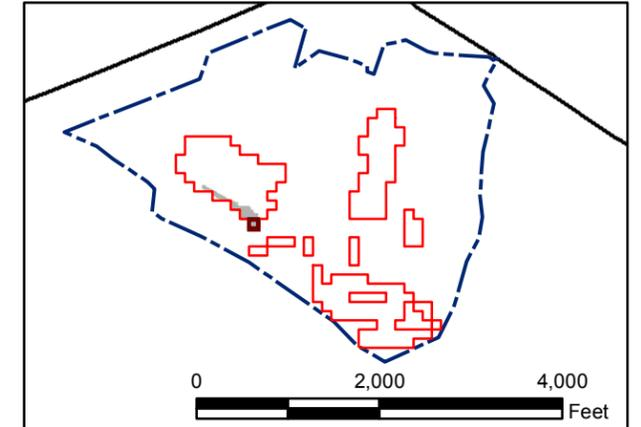
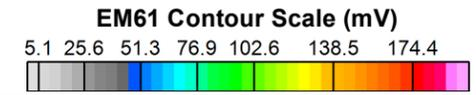


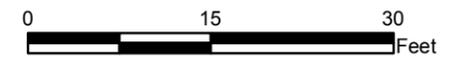
Legend

Grid B2J7E2


- 32004 Target Location
- Special Case Area and Non-Completed Work Areas
- Interim Action Ranges MRA
- Major Road



State Plane California IV, NAD 1983 (U.S. Survey Foot)



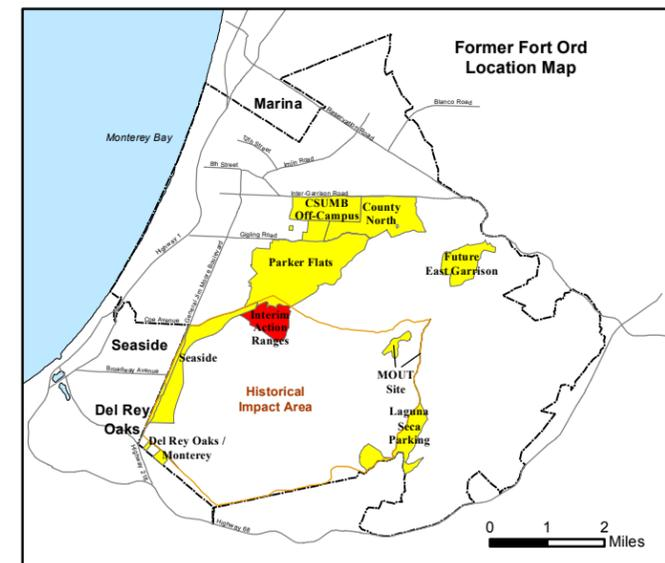
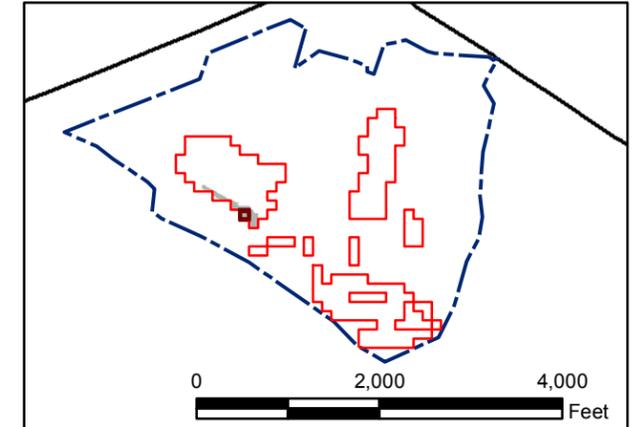
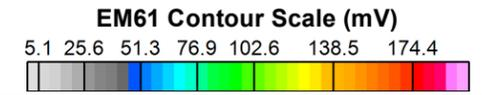
Interim Action Ranges MRA
Range 47 SCA
Additional Post-Sift
DGM Mapbook
 FORA ESCA RP
 Monterey County, California



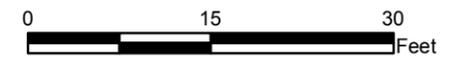
Legend

Grid B2J7F1

- 32004 Target Location
- Special Case Area and Non-Completed Work Areas
- - - Interim Action Ranges MRA
- Major Road

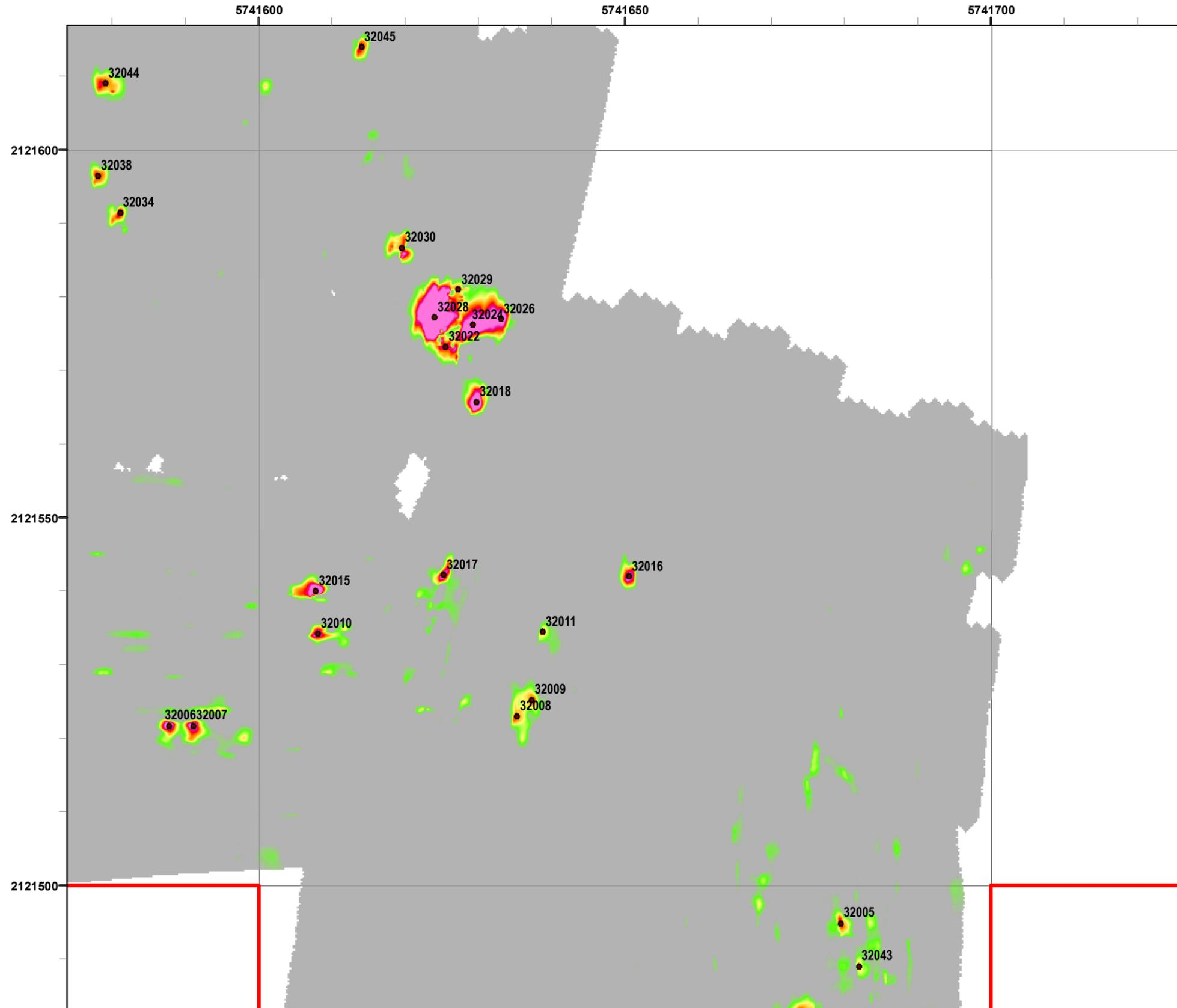


State Plane California IV, NAD 1983 (U.S. Survey Foot)



Interim Action Ranges MRA
Range 47 SCA
Additional Post-Sift
DGM Mapbook
 FORA ESCA RP
 Monterey County, California

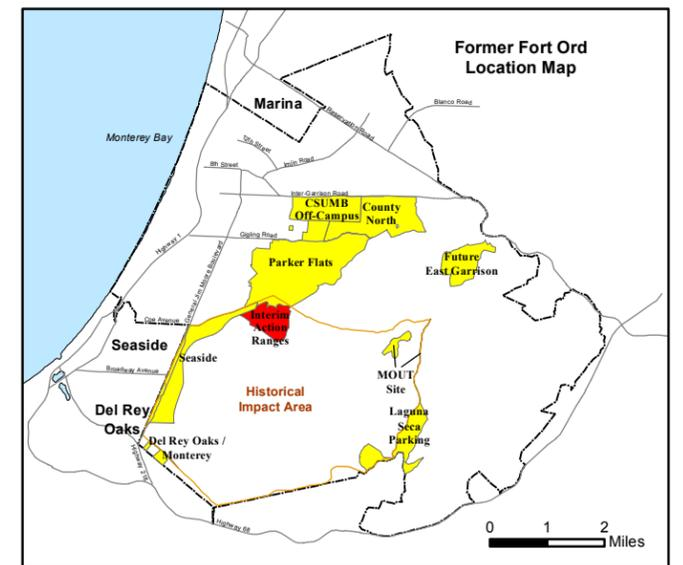
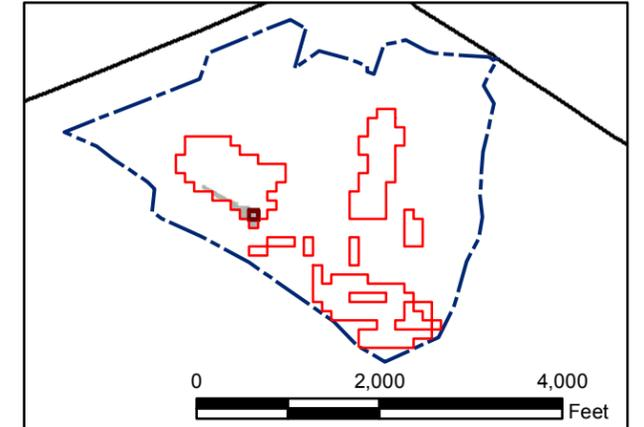
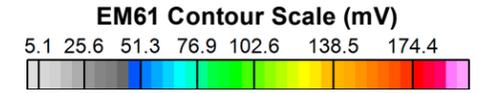
Document Path: Z:\GIS\PROJECTS_ENV\FI010595956_GIS\Projects\Interim Action Ranges\IRACR\Appendix F\F1J-1_IAR_R47_Additional_Post-Sift_DGM_Mapbook.mxd



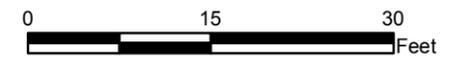
Legend

Grid B2J7F2

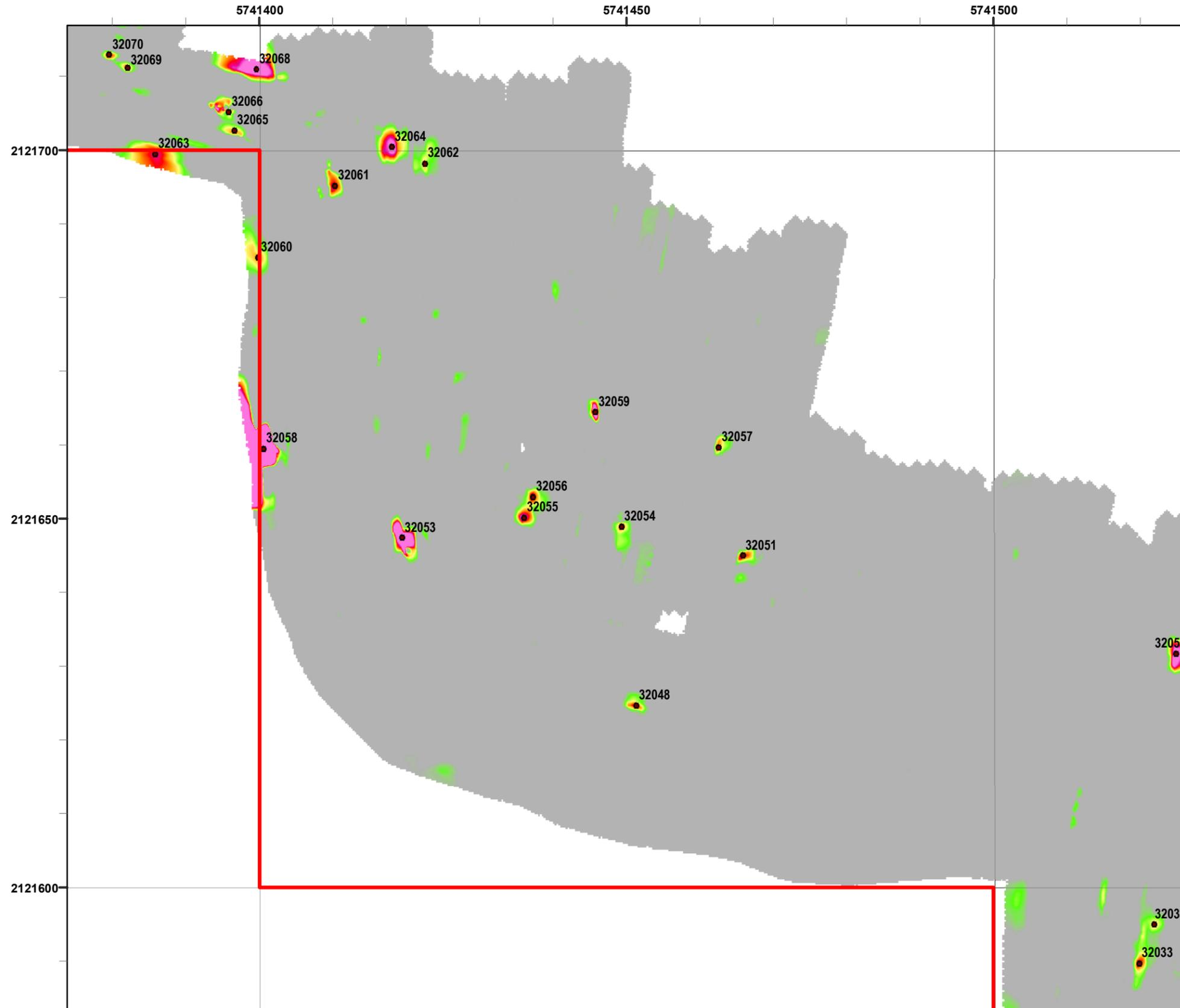
- 32004 Target Location
- Special Case Area and Non-Completed Work Areas
- Interim Action Ranges MRA
- Major Road



State Plane California IV, NAD 1983 (U.S. Survey Foot)

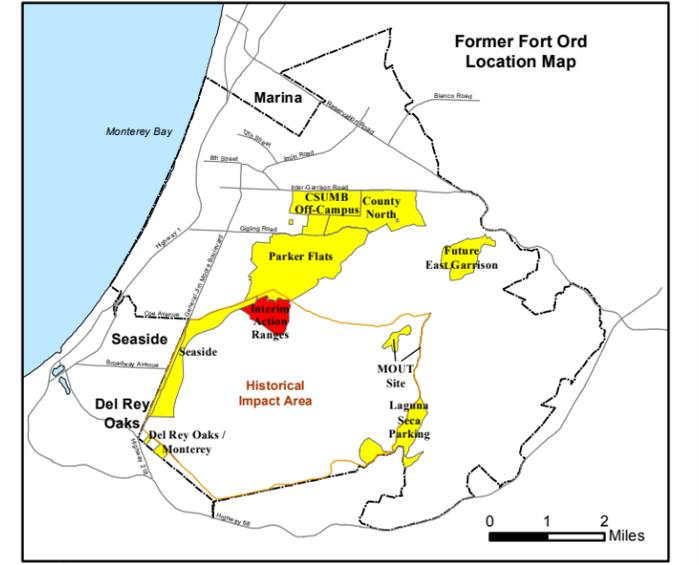
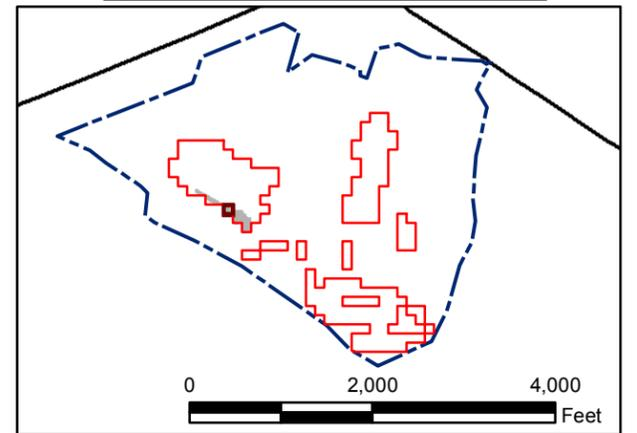
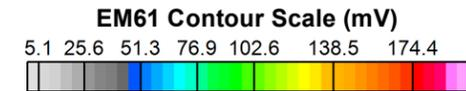


Interim Action Ranges MRA
Range 47 SCA
Additional Post-Sift
DGM Mapbook
 FORA ESCA RP
 Monterey County, California




Legend Grid B2J6G0

- 32004 Target Location
- Special Case Area and Non-Completed Work Areas
- Interim Action Ranges MRA
- Major Road



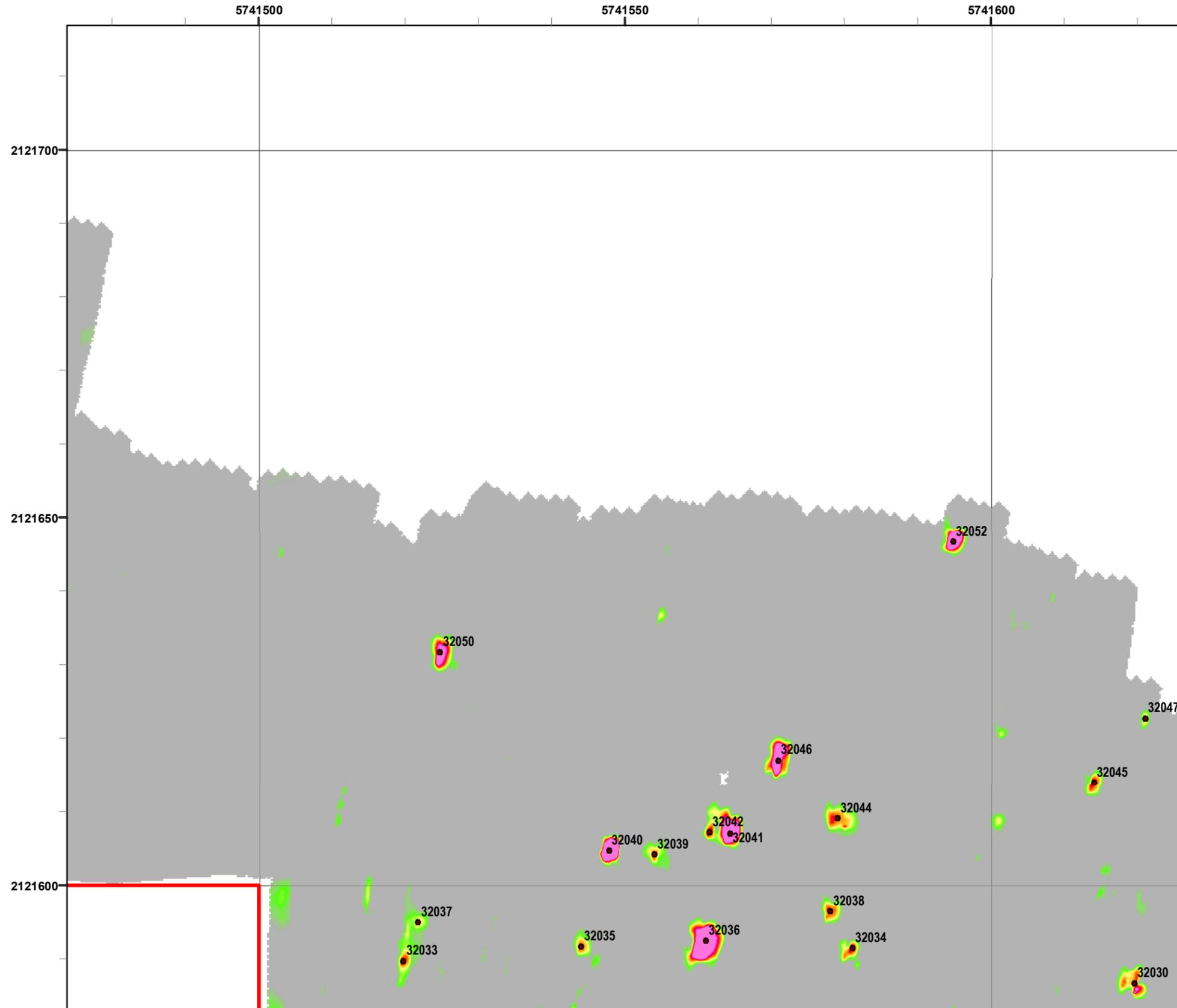
State Plane California IV, NAD 1983 (U.S. Survey Foot)

0 15 30 Feet



**Interim Action Ranges MRA
Range 47 SCA
Additional Post-Sift
DGM Mapbook**

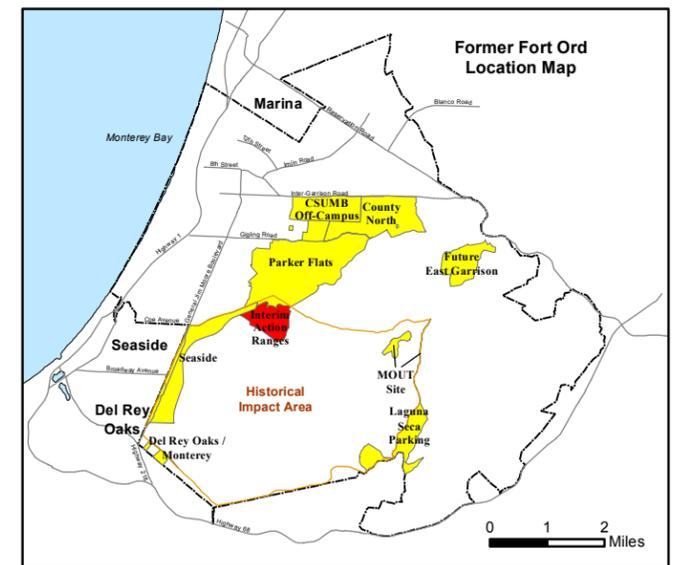
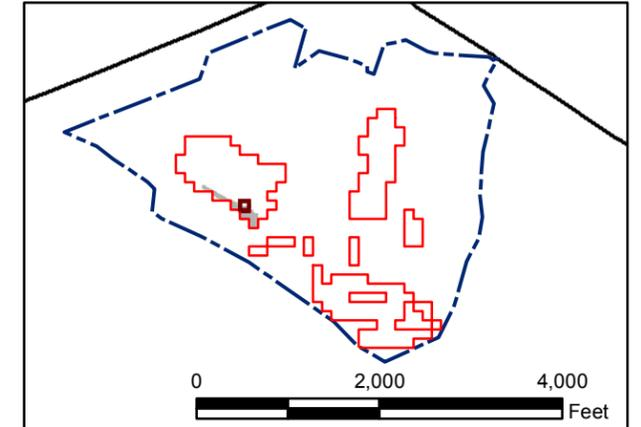
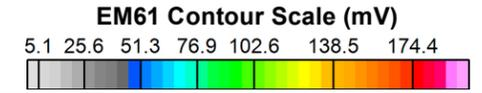
FORA ESCA RP
Monterey County, California



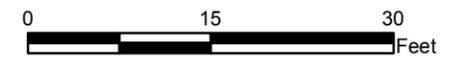
Legend

Grid B2J7G1

- 32004 Target Location
- Special Case Area and Non-Completed Work Areas
- Interim Action Ranges MRA
- Major Road

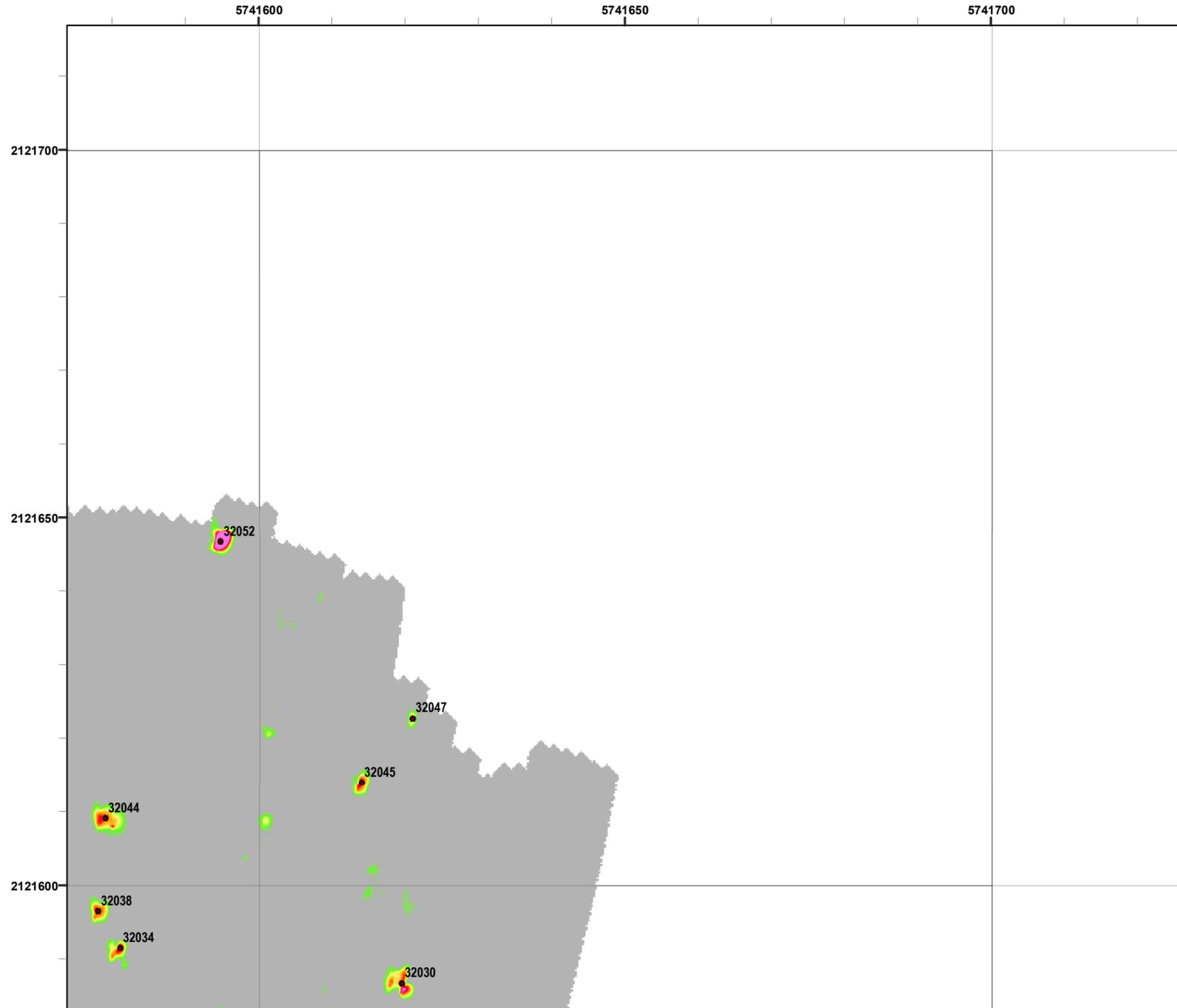


State Plane California IV, NAD 1983 (U.S. Survey Foot)



Interim Action Ranges MRA
Range 47 SCA
Additional Post-Sift
DGM Mapbook

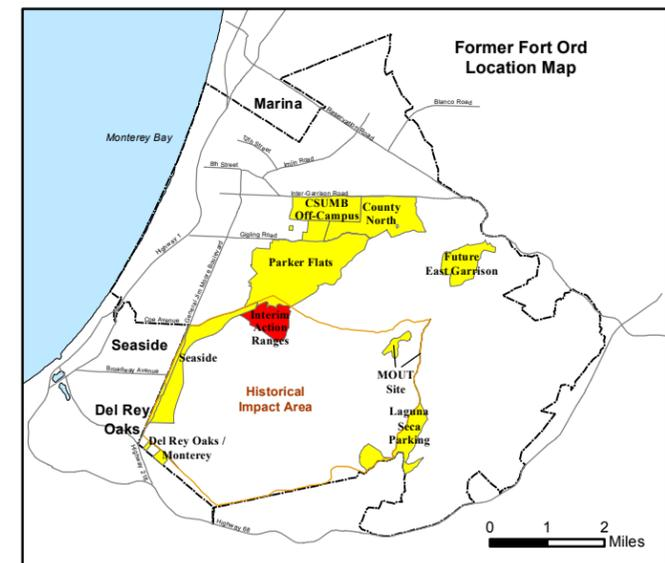
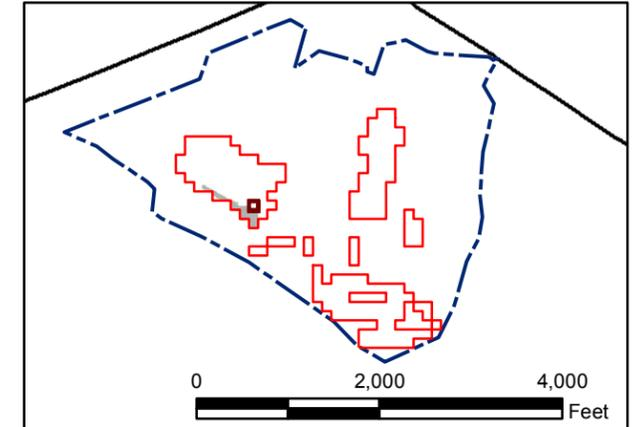
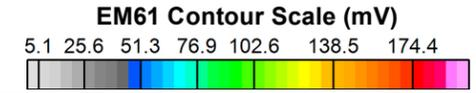
FORA ESCA RP
 Monterey County, California



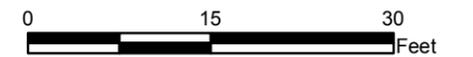
Legend

Grid B2J7G2

- 32004 Target Location
- Special Case Area and Non-Completed Work Areas
- ▬ Interim Action Ranges MRA
- ▬ Major Road



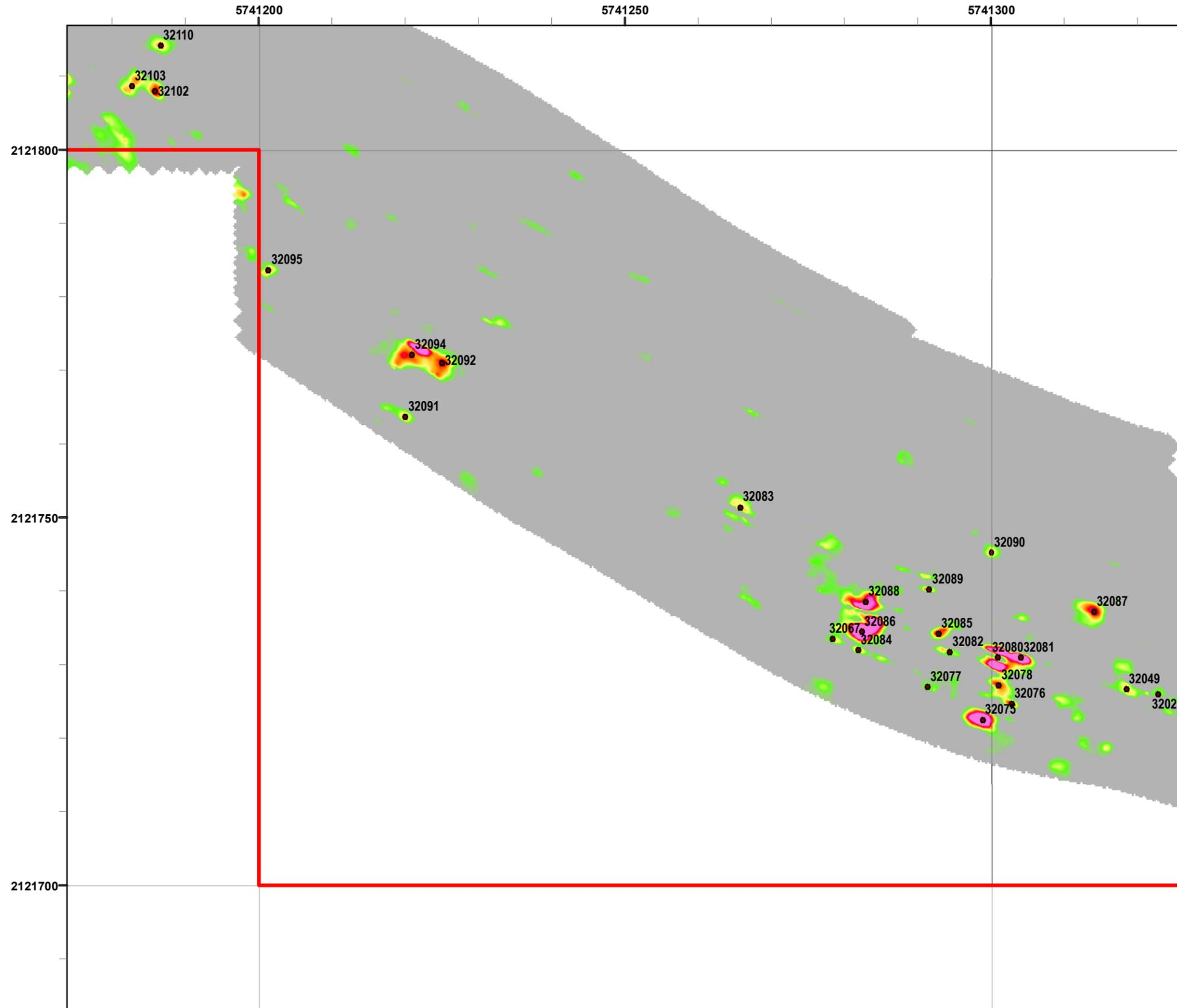
State Plane California IV, NAD 1983 (U.S. Survey Foot)



**Interim Action Ranges MRA
Range 47 SCA
Additional Post-Sift
DGM Mapbook**

FORA ESCA RP
Monterey County, California

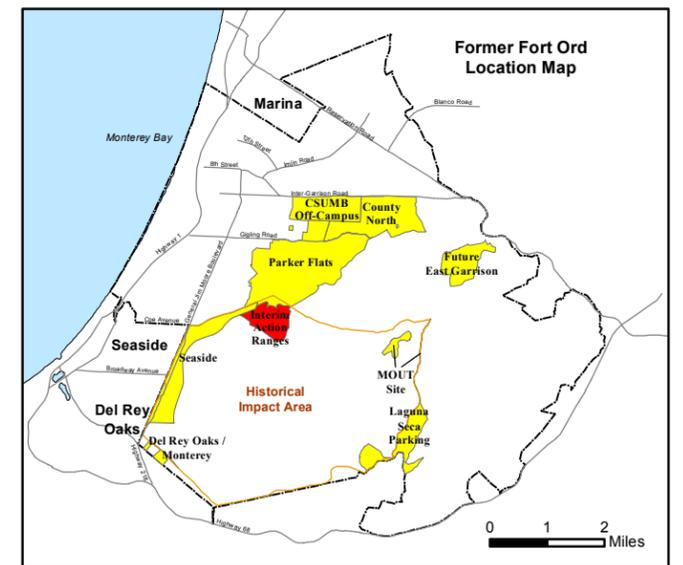
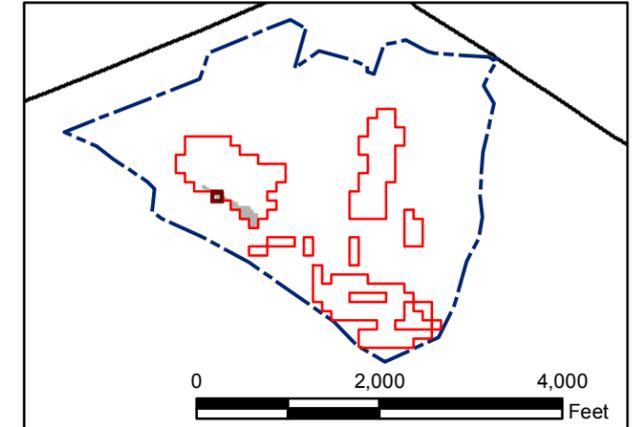
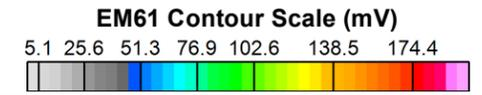
Document Path: Z:\GIS\PROJECTS\ENVI\010595956_GIS\Projects\Interim Action Ranges\IRACR\Appendix F\F1J-1_IAR_R47_Additional_Post-Sift_DGM_Mapbook.mxd



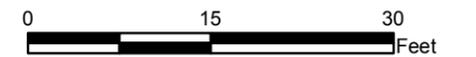
Legend

Grid B2J6H8

- 32004 Target Location
- Special Case Area and Non-Completed Work Areas
- ▬ Interim Action Ranges MRA
- ▬ Major Road

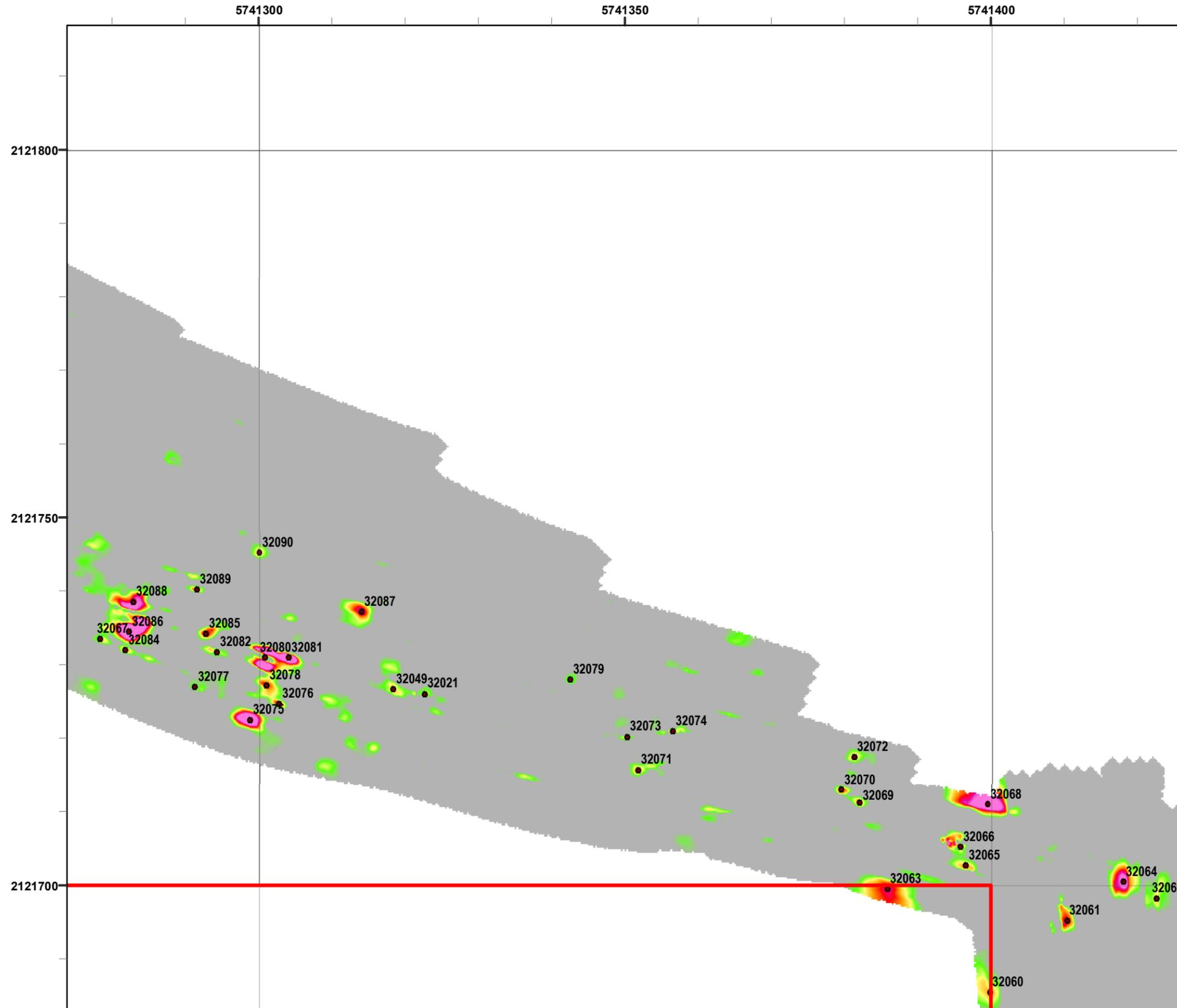


State Plane California IV, NAD 1983 (U.S. Survey Foot)



**Interim Action Ranges MRA
Range 47 SCA
Additional Post-Sift
DGM Mapbook**

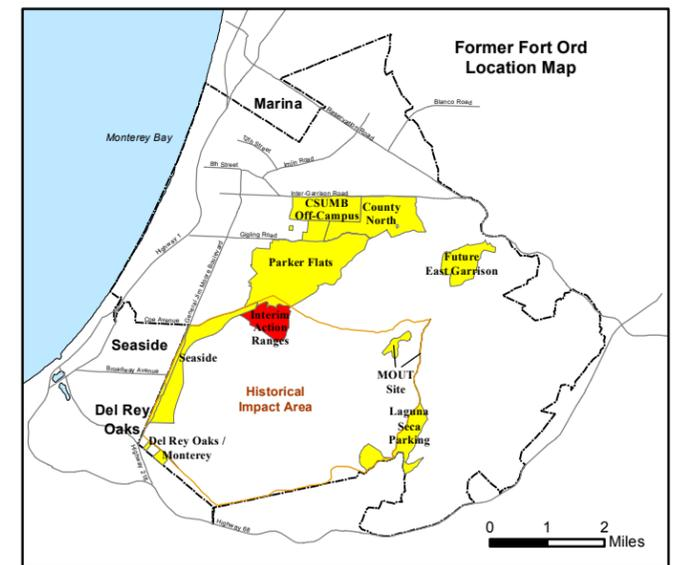
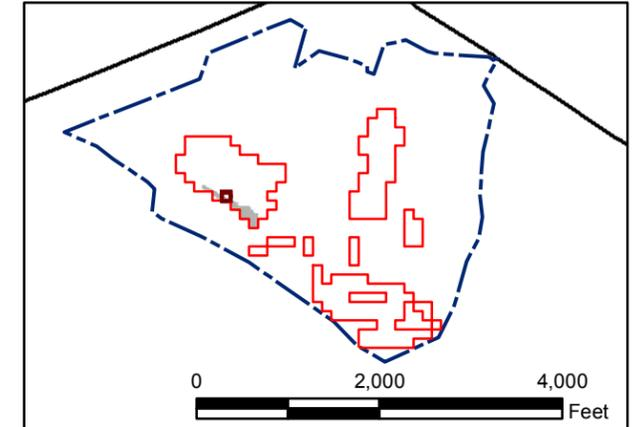
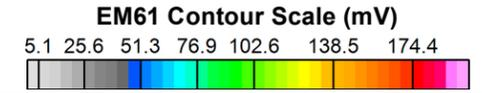
FORA ESCA RP
Monterey County, California



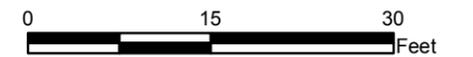
Legend

Grid B2J6H9

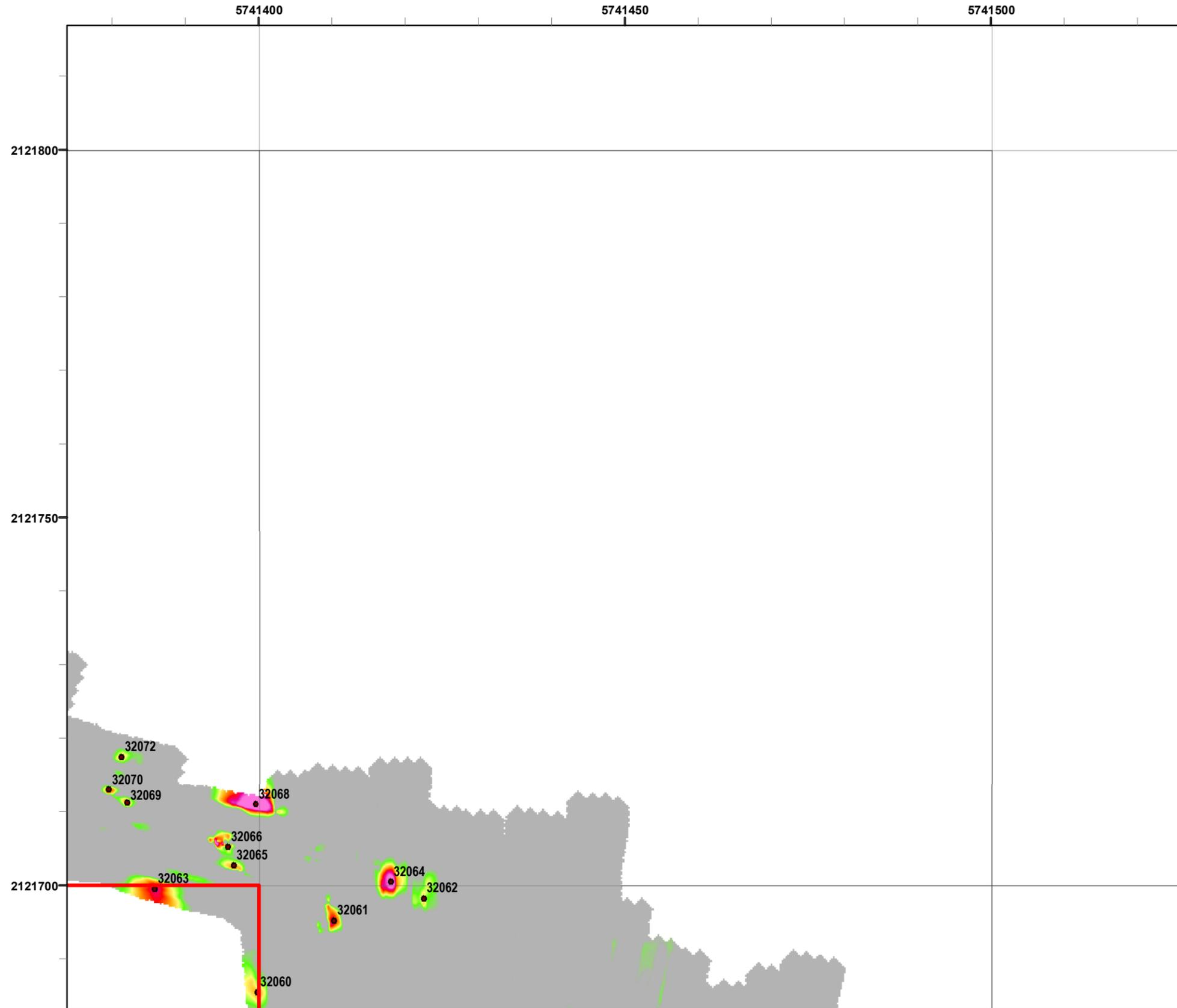
- 32004 Target Location
- Special Case Area and Non-Completed Work Areas
- ▬ Interim Action Ranges MRA
- ▬ Major Road



State Plane California IV, NAD 1983 (U.S. Survey Foot)



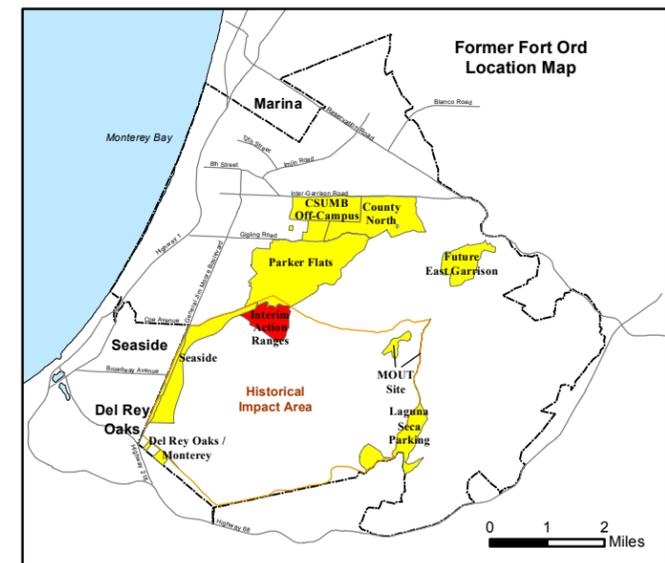
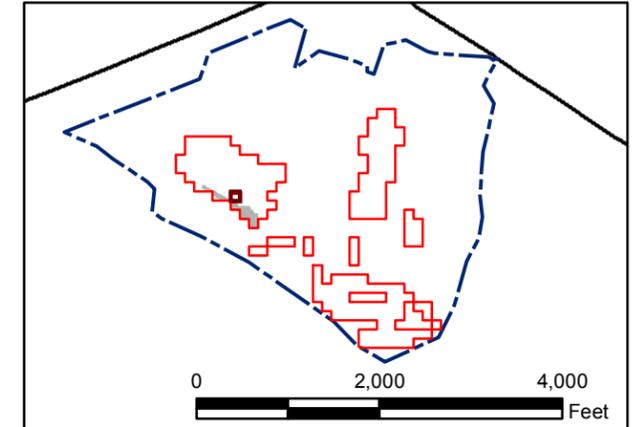
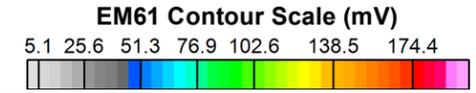
**Interim Action Ranges MRA
Range 47 SCA
Additional Post-Sift
DGM Mapbook**
FORA ESCA RP
Monterey County, California



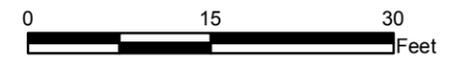
Legend

Grid B2J6H0

- 32004 Target Location
- Special Case Area and Non-Completed Work Areas
- Interim Action Ranges MRA
- Major Road



State Plane California IV, NAD 1983 (U.S. Survey Foot)



Interim Action Ranges MRA
Range 47 SCA
Additional Post-Sift
DGM Mapbook

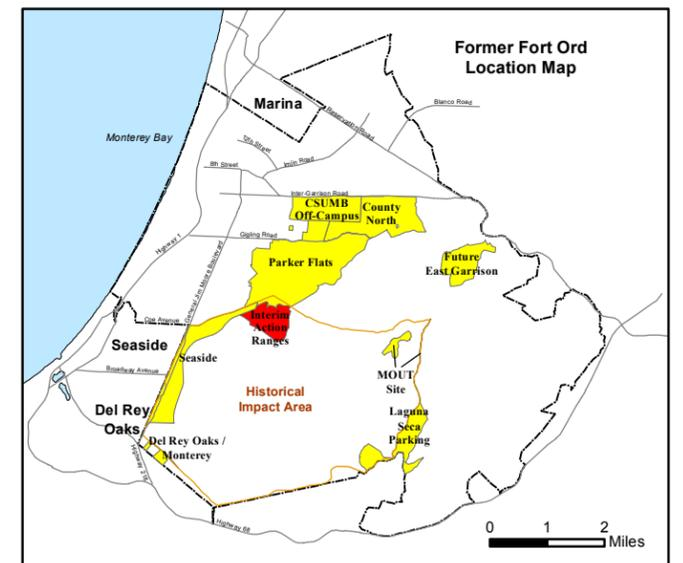
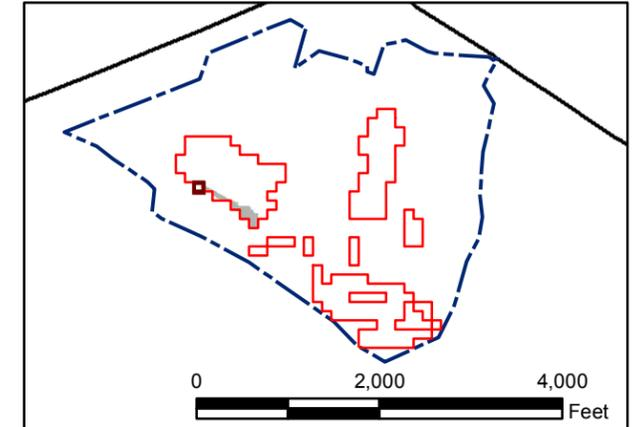
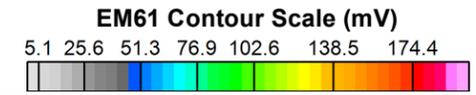
FORA ESCA RP
 Monterey County, California



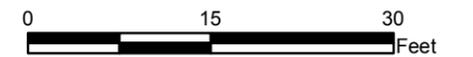
Legend

Grid B2J6I6

- 32004 Target Location
- Special Case Area and Non-Completed Work Areas
- ▬ Interim Action Ranges MRA
- ▬ Major Road

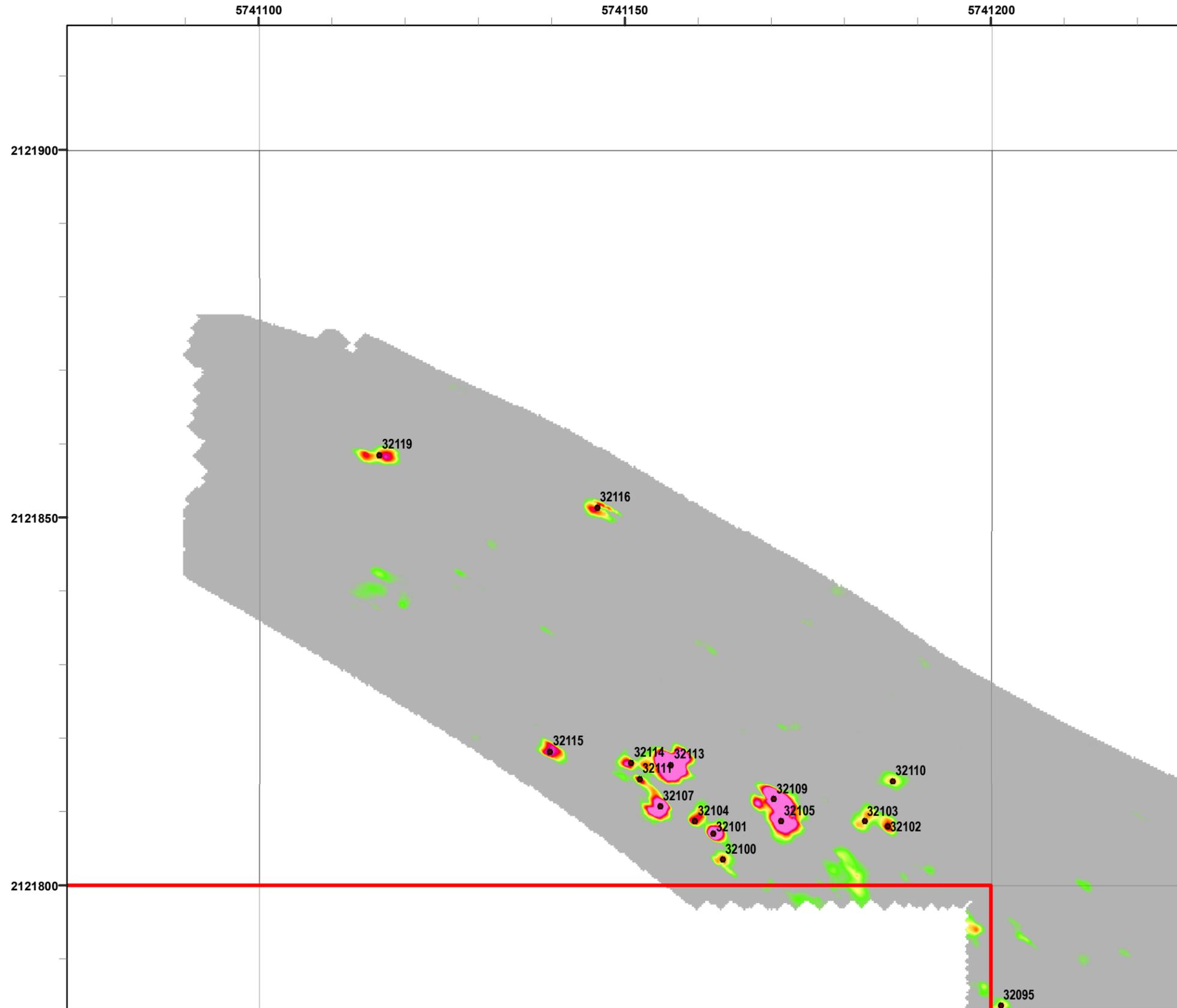


State Plane California IV, NAD 1983 (U.S. Survey Foot)



Interim Action Ranges MRA
Range 47 SCA
Additional Post-Sift
DGM Mapbook
 FORA ESCA RP
 Monterey County, California

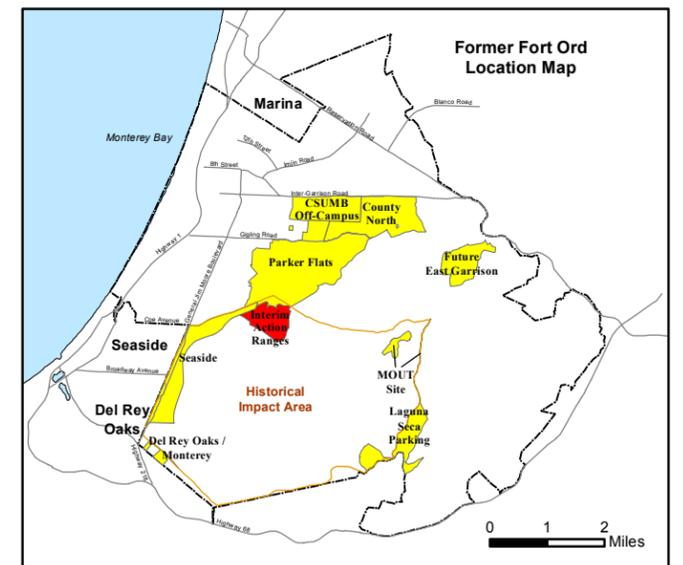
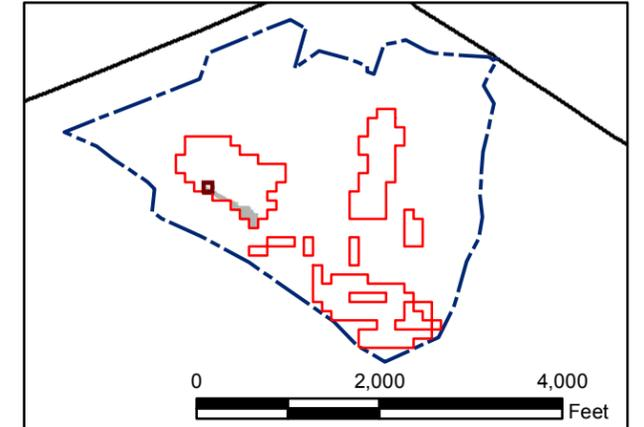
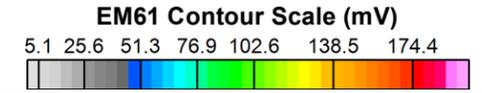
Document Path: Z:\GIS\PROJECTS\ENM\FIord\0595956_GIS\Projects\Interim Action Ranges\IRACR\Appendix F\F1J-1_IAR_R47_Additional_Post-Sift_DGM_Mapbook.mxd



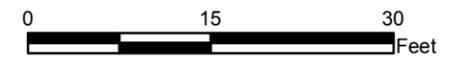
Legend

Grid B2J6I7

- 32004 Target Location
- Special Case Area and Non-Completed Work Areas
- ▬ Interim Action Ranges MRA
- ▬ Major Road




State Plane California IV, NAD 1983 (U.S. Survey Foot)



Interim Action Ranges MRA
Range 47 SCA
Additional Post-Sift
DGM Mapbook

FORA ESCA RP
 Monterey County, California

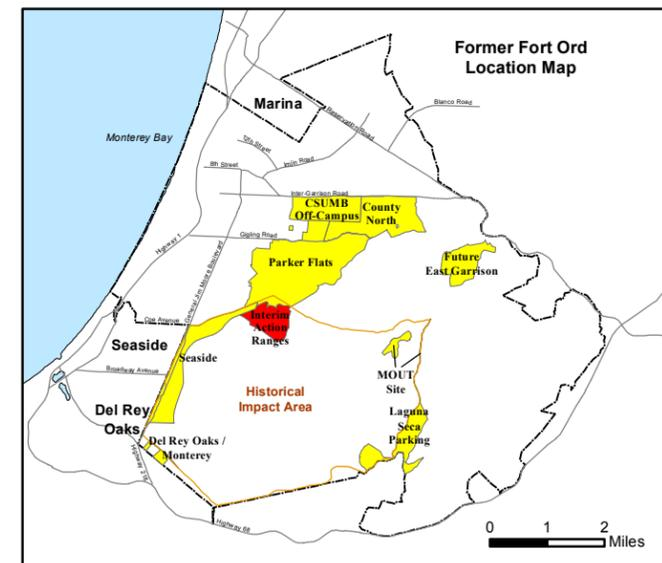
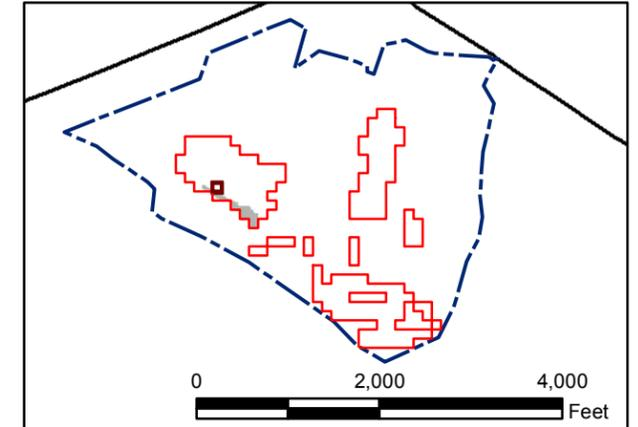
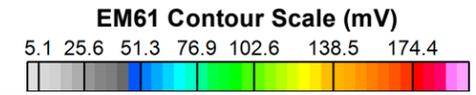
Document Path: Z:\GIS\PROJECTS\ENVI\010595956_GIS\Projects\Interim Action Ranges\IRACR\Appendix F\F1J-1_IAR_R47_Additional_Post-Sift_DGM_Mapbook.mxd



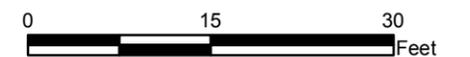
Legend

Grid B2J618

- 32004 Target Location
- Special Case Area and Non-Completed Work Areas
- Interim Action Ranges MRA
- Major Road



State Plane California IV, NAD 1983 (U.S. Survey Foot)



**Interim Action Ranges MRA
Range 47 SCA
Additional Post-Sift
DGM Mapbook**

FORA ESCA RP
Monterey County, California